

12 December 2020

Local transmission cases as of 0:00 today (cumulative since 3 January 2020)

	Total				Ci	ty				
	iotai	Seoul	Busan	Daegu	Incheon	Gwangju	Daejeon	Ulsan	Sejong	
New	928	359	58	35	42	9	18	23	1	
Cumulative	36,872	11,211	1,101	7,220	1,637	699	569	364	102	
					Province					
	Gyeonggi	Gangwon	Chung- buk	Chung- nam	Jeon- buk	Jeon- nam	Gyeong- buk	Gyeong- nam	Jeju	
New	268	36	21	9	5	8	19	17	0	
Cumulative	8,443	749	457	958	426	420	1,722	715	79	

^{*} Correction (of error due to technical system update) (December 9, 0:00, Seoul -8, Busan -1, Daegu -1, Chungbuk -2, Gyeongnam -2, Jeju -2)

Imported cases, as of 0:00 today (cumulative since 3 January 2020)

	Region/Country							Where confirmed		Nationality	
	Total	China	Asia ex-China	Europe	America	Africa	Oceania	Point of Entry	Community	Korean	Other
New	22	0	8	5	7	2	0	12	10	13	9
Total	4.864	30	2,315	886	1,467	148	18	2,259	2,605	2,645	2,219
TOtal	4,004	(0.6%)	(47.6%)	(18.2%)	(30.2%)	(3.0%)	(0.4%)	(46.4%)	(53.6%)	(54.4%)	(45.6%)

^{*} Asia excluding China: Philippines 2, Bangladesh 2, Russia 3, Japan 1 Europe: Bulgaria 1, Ukaraine 1, Turkey 1, Hungary 1, Croatia 1 America: US 7 Africa: Algeria 1, Ethiopia 1

Case status, as of 0:00 today (cumulative since 3 January 2020)

	Discharged from isolation	Under isolation	Severe/critical cases	Deceased
As of 0:00 11 December (Fri)	31,157	9,057	169	572
As of 0:00 12 December (Sat)	31,493	9,665	179	578
Difference	(+)336	(+)608	(+)10	(+)6

^{*} Based on case data reported to the KDCA

^{**} Severe/Critical: patients treated with high flow oxygen therapy, mechanical ventilator, ECMO (Extracorporeal Membrane Oxygenation), CRRT (Continuous Renal Replacement Therapy)

^{*} Figures subject to correction based on findings from epidemiological investigations

^{*} Correction (of error due to technical system update) (December 9, 0:00, Seoul -8, Busan -1, Daegu -1, Chungbuk -2, Gyeongnam -2, Jeju -2)



12 December 2020

Recent major local clusters as of 12:00 today

Location	Cluster	New cases	Total cases
Seoul Gangseo-gu	Religious facility	90	91
Seoul Seocho-gu	University hospital	8	9
Seoul Eunpyung-gu	Station	4	14
Seoul Jongno-gu	Restaurant	14	230
Gyeonggi Ansan-si	Convalescent hospital	11	12
Gyeonggi Bucheon-si	Convalescent hospital	66	66
Gyeonggi Kwangmyung-si	Sports class	9	10
Gyeonggi Gunpo-si	Week-days shelter	6	32
Gyeonggi Sungnam-si	Insurance company	11	12
Gyeonggi Kangreung-si	Guitar class	7	18
Gyeonggi Sooncheon-si	Mathematics hagwon	8	9
Daegu Dalsung-gun	Religious facility	31	32
Ulsan Buk-gu	Highschool	17	18
Ulsan Nam-gu	Middle school	7	27
Jeju	Mission center	5	6

^{*} The specific figures may differ from the daily reported statistics or figures disclosed by local municipalities due to factors such as report timing and differences in the time period considered



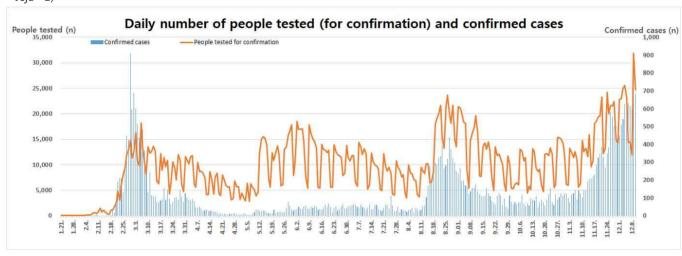
12 December 2020

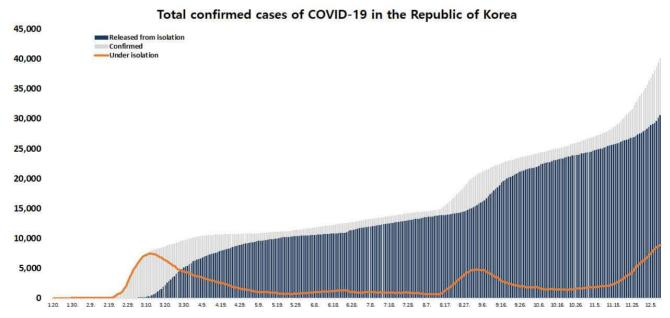
Overall case and test status as of 0:00 today (cumulative since 3 January 2020)

Period			Tocting in	Tested negative				
(since 3 Jan)	Total	Confirmed	Discharged from isolation	Under isolation	Deceased		(PCR)	
As of 0:00 10 December (Thu)	3,311,213	40,786	31,157	9,057	572	77,688	3,192,739	
As of 0:00 11 December (Fri)	3,349,864	41,736	31,493	9,665	578	86,742	3,221,386	
Difference	+38,651	+950	+336	+608	+6	+9,054	+28,647	

^{*} Based on case data reported to the KDCA

 $^{^{1}}$ Correction (of error due to technical system update) (December 9, 0:00, Seoul -8, Busan -1, Daegu -1, Chungbuk -2, Gyeongnam -2, Jeju -2)





^{**} Testing in progress includes number of completed tests with negative results that are being recorded with delays ** Figures subject to correction based on findings from epidemiological investigations



12 December 2020

Regional distribution of cases as of 0:00 today (cumulative since 3 January 2020)

Davies	New	cases	Total cases	(%)	Incidence rate*
Region	Local	Imported	Total cases	(%)	(per 100,000)
Seoul	359	3	11,788	(28.24)	121.11
Busan	58	1	1,178	(2.82)	34.53
Daegu	35	0	7,321	(17.54)	300.47
Incheon	42	0	1,779	(4.26)	60.18
Gwangju	9	0	785	(1.88)	53.89
Daejeon	18	0	610	(1.46)	41.38
Ulsan	23	0	421	(1.01)	36.70
Sejong	1	0	124	(0.30)	36.22
Gyeonggi	268	4	9,406	(22.54)	70.99
Gangwon	36	0	789	(1.89)	51.22
Chungbuk	21	0	519	(1.24)	32.45
Chungnam	9	1	1,054	(2.53)	49.66
Jeonbuk	5	1	489	(1.17)	26.91
Jeonnam	8	0	473	(1.13)	25.37
Gyeongbuk	19	0	1,816	(4.35)	68.21
Gyeongnam	17	0	818	(1.96)	24.34
Jeju	0	0	107	(0.26)	15.95
Border Screening	0	12	2,259	(5.41)	-
Total	928	22	41,736	(100)	80.50

^{*} Total (cumulative) number of cases reported since January 2020 of region / Population of region (based on resident registration data of the Ministry of the Interior as of January 2020)

^{*} Incidence rate based on the number of confirmed cases with the address of the reporting institution

¹ Correction (of error due to technical system update) (December 9, 0:00, Seoul -8, Busan -1, Daegu -1, Chungbuk -2, Gyeongnam -2, Jeju – 2)



12 December 2020

Confirmed cases by gender and age group

		Now sasas	(0/)	Total cases	(%)	Incidence rate*
		New cases (%)		Total Cases	(70)	(per 100,000)
Total		950	(100)	41,736	(100)	80.50
Sex	Male	436	(45.89)	20,029	(47.99)	77.44
Sex	Female	514	(54.11)	21,707	(52.01)	83.54
	80 or above	68	(7.16)	1,854	(4.44)	97.62
	70-79	69	(7.26)	3,231	(7.74)	89.57
	60-69	148	(15.58)	6,385	(15.30)	100.64
	50-59	174	(18.32)	7,619	(18.26)	87.91
Age	40-49	142	(14.95)	5,856	(14.03)	69.80
	30-39	114	(12.00)	5,391	(12.92)	76.52
	20-29	97	(10.21)	7,492	(17.95)	110.07
	10-19	86	(9.05)	2,598	(6.22)	52.59
	0-9	52	(5.47)	1,310	(3.14)	31.58

^{*} Total (cumulative) number of cases reported since January 2020 by sex and age / Population by sex and age (based on resident registration data of the Ministry of the Interior as of January 2020)

Deaths by gender and age group

		New deaths	(%)	Total deaths	(%)	Case fatality rate (%)
Total		6	(100)	578	(100)	1.38
Sex	Male	3	(50.00)	295	(51.04)	1.47
sex	Female	3	(50.00)	283	(48.96)	1.30
	80 or above	4	(66.67)	298	(51.56)	16.07
	70-79	2	(33.33)	180	(31.14)	5.57
	60-69	0	(0.00)	68	(11.76)	1.06
	50-59	0	(0.00)	25	(4.33)	0.33
Age	40-49	0	(0.00)	5	(0.87)	0.09
	30-39	0	(0.00)	2	(0.35)	0.04
	20-29	0	(0.00)	0	(0.00)	0.00
	10-19	0	(0.00)	0	(0.00)	0.00
	0-9	0	(0.00)	0	(0.00)	0.00

^{*} Case fatality rate (CFR) = Number of deaths / Number of confirmed cases x 100



12 December 2020

AGE DISTRIBUTION OF SEVERE/CRITICAL CASES

11.29. 11.30. 12.1. 12.2. 12.3. 12.4. 12.5. 12.6. 12.7. 12.8. 12.9. 12.10. 12.11. 12.12.

Total 76 76 97 101 117 116 121 125 126 134 149 172 169 179

	Severe/Critical	(%)	
Total	179	(100.0)
80 and above	38	(21.2)
70-79	66	(36.9)
60-69	45	(25.1)
50-59	27	(15.1)
40-49	3	(1.7)
30-39	0	(0.0)
20-29	0	(0.0)
10-19	0	(0.0)
0-9	0	(0.0)

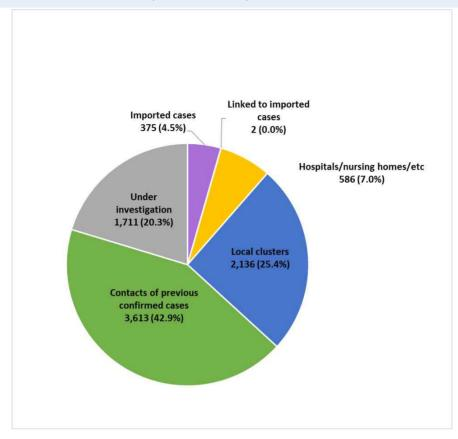
^{*} Severe/Critical: patients treated with high flow oxygen therapy, mechanical ventilator, ECMO (Extracorporeal Membrane Oxygenation), CRRT (Continuous Renal Replacement Therapy)

^{*} ICU treatment is decided based on the need for intensive care based on factors such as clinical condition and presence of any underlying medical condition and may differ from severe and critical case classification criteria. The number of severe/critical cases may not match the number of patients in ICU.

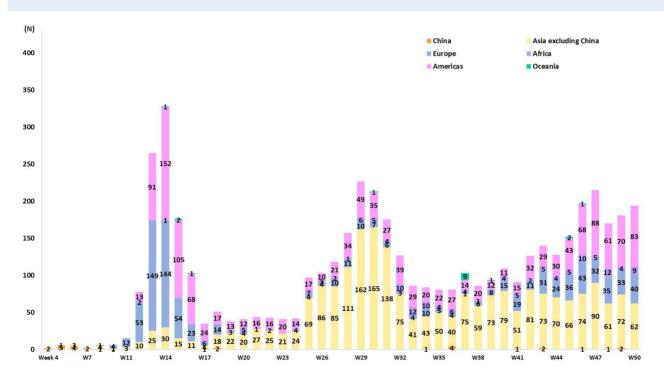
^{*} Figures subject to correction based on findings from epidemiological investigations

12 December 2020

NEW CASES (LAST 2 WEEKS) BY CHAIN OF TRANSMISSION



IMPORTED CASES





12 December 2020

REGIONAL DISTRIBUTION AND EPIDEMIOLOGICAL LINKS OF CONFIRMED CASES

Confirmed cases									. 41 II/IVII	
					usters					
Region	Total	Imported cases	Sub- total	Shin- cheonji cluster	Other local clusters	Imported related	Other*	Under investigation	New cases	Other major clusters
Seoul	11,788	577	5,609	8	5,521	80	3,284	2,318	362	Past large clusters: • Sarang Jeil Church (1173)
Busan	1,178	77	770	12	703	55	209	122	59	Aug 15 Seoul rallies (650)Nightclubs (277)
Daegu	7,321	101	5,493	4,512	974	7	959	768	35	Yongjin Woori Jeil Church (221)
Incheon	1,779	142	1,028	2	1,017	9	380	229	42	Richway (210) Guro-gu call center
Gwangju	785	86	572	9	557	6	72	55	9	(170) • Coupang fulfillment center (152)
Daejeon	610	41	339	2	336	1	151	79	18	Gwangju door-to-door sales (450)
Ulsan	421	57	301	16	281	4	39	24	23	(150)Newly planted churches group (119)
Sejong	124	22	70	1	68	1	18	14	1	J 1 (/
Gyeonggi	9,406	963	4,412	29	4,315	68	2,606	1,425	272	
Gangwon	789	40	522	17	504	1	142	85	36	
Chung- buk	519	62	217	6	204	7	158	82	21	
Chung- nam	1,054	96	578	0	577	1	242	138	10	
Jeonbuk	489	63	298	1	296	1	85	43	6	
Jeonnam	473	53	326	1	323	2	62	32	8	
Gyeong- buk	1,816	94	1,327	565	762	0	233	162	19	
Gyeong- nam	818	103	539	32	504	3	102	74	17	
Jeju	107	28	35	0	34	1	28	16	0	
Ports of Entry	2,259	2,259	0	0	0	0	0	0	12	
Total	41,736	4,864 (11.7)	22,436 (53.8)	5,213 (12.5)	16,976 (40.7)	247 (0.6)	8,770 (21.0)	5,666 (13.6)	950	

^{*} Includes contacts of confirmed cases

^{**} The interim classification is based on the reporting location, which may change depending on further epidemiological investigation.